- ARTICLE -

Location, Location, Location: A viewshed analysis of *heiau* spatial and temporal relationships in leeward Kohala, Hawaiʻi

Natasha Phillips^{1,2} Thegn N. Ladefoged^{2,3} Blair W. McPhee⁴ & Gregory P. Asner⁵

ABSTRACT

Late pre-European contact Hawaiian society was agriculturally based with visible religious structures acting to legitimise and reinforce elite control and management of subsistence and surplus production. The dynamic materialization of elite management of agricultural production has been documented in the leeward Kohala field system (LKFS) by analysing the spatial distribution of agricultural alignments, trails, and the division and realignment of traditional community-based land units (*ahupua'a*). Additional studies have documented the spatial expressions and significance of religious structures (*heiau*) in relation to these land-units. In this analysis we build on these previous studies by investigating the inter-visibility of *heiau*. We document shifts in the construction of *heiau* whereby decreases in the number of structures through time led to a concomitant increase in size and total viewshed breadth. Newly constructed *heiau* were built to command large viewsheds while taking into account the location and views of pre-existing religious features. These changing patterns reflect ideological shifts and the materialization of production management instrumental in chiefly and religious control.

Keywords: Hawai'i, ahupua'a, heiau, viewshed, GIS, LiDAR

INTRODUCTION

The Hawaiian archipelago presents a unique opportunity for archaeologists to study religious authority, social cohesion and chiefly-regulated economies in one of the most isolated and diverse environments of the Pacific Islands (Kolb 1992, 1994b; Kirch 2010; Hommon 2013; McCoy 2014). Between first settlement and European contact people living in the islands developed complex managerial systems set within highly constrained political economies (Earle 2000). These developments were expressed not only in intensified agricultural practices and the associated division of increasingly territorial land units (Ladefoged &

Corresponding author: np989@uowmail.edu.au Submitted 27/2/15, accepted 28/6/15 Graves 2006), but also in the construction of an array of religious structures, including a range of temples (*heiau*) (McCoy 2014).

The development of intensified fixed-field dryland agriculture began in the fifteenth century and continued into the early historic era (Ladefoged et al. 2008). A complex religious system-which was materialized in heiau or temples-manifested itself concurrently with intensive agricultural development and provided a practical avenue for negotiating social inequalities and legitimising group interests (Kolb 1994a). Many religious structures are documented in the leeward Kohala field system (LKFS) (Figure 1) and their spatial and temporal distribution studied in detail (Mulrooney & Ladefoged 2005; McCoy et al. 2011; McCoy et al. 2012). Building on the seriation of heiau initially developed by Mulrooney & Ladefoged (2005) and later revised by McCoy et al. (2011), we explore the spatial interrelationships of heiau and changing territorial boundaries via a GIS-based viewshed analysis with airborne LiDAR (light detection and ranging). We note how visibility from heiau reflects the materialization of changing socio-political relations in the pre-contact chiefdoms of leeward Kohala.

Hawaiian religious features and territorial units

Heiau are places of religious significance that were often

¹ Centre for Archaeological Science, School of Earth and Environmental Sciences, Northfields Avenue, Building 41, University of Wollongong, NSW 2522, Australia

² Anthropology, School of Social Sciences – Te Pokapū Pūtaiao Pāpori, University of Auckland, Auckland 1010, New Zealand

³ Te Pūnaha Matatini, Private Bag 92019, Auckland 1101, New Zealand

⁴ Evolutionary Studies Institute, University of the Witwatersrand, Johannesburg, Private Bag 3, Wits 2050, South Africa

⁵ Department of Global Ecology, Carnegie Institution for Science, 260 Panama St., Stanford, CA 94305, USA

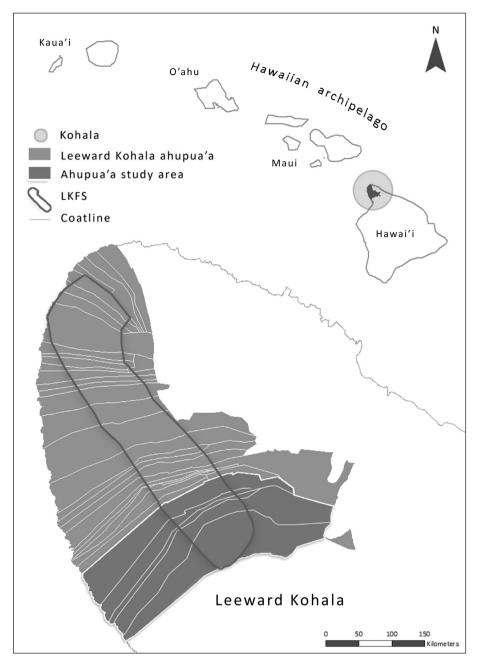


Figure 1. Hawaiian archipelago showing the location of Leeward Kohala (LK) together with a detail of the LK Field System (LKFS) extending across recorded *ahupua'a* boundary zones. The southernmost *ahupua'a* shaded in dark grey indicates the study area considered in this paper.

materialized with the construction of rock foundations, although not all *heiau* have culturally constructed expressions (Valeri 1985f; Cachola-Abad 1996; McCoy 2014). By the 15th century AD, *heiau* were constructed to physically and visually manifest the power of elites (Kolb 1994b, 1994a; Earle 2000; Kolb 2006). Many of these structures were monumental in size and were closely associated with displays of ritualistic activity, whilst a number of smaller temples acted to reinforce and emphasise the omnipresence of chiefly and religious authority throughout social and economic life in Hawaiian society (Valeri 1985; Stokes 1991).

Valeri (1985) defines two discreet types of worship at *heiau*. These correlate with a temple's form and function, providing a heuristic basis for behavioural interpretation of varying patterns in the distribution and size of *heiau* viewsheds. The first type of worship relates to productivity rituals conducted by an array of priests, commoners and chiefs (Mulrooney & Ladefoged 2005). These activities generally occurred at smaller shrines and were concerned with the production of food, the success of agricultural

harvests, the continuation of suitable rains, and the successful yields of fish as well as other collected resources (Valeri 1985; Mulrooney & Ladefoged 2005). These temples were associated with one or more specific gods and were a focus for the collection and redistribution of tribute and food-stuffs intended for the chiefly elite (Valeri 1985). They were generally small enough to accommodate a group of a few dozen people during ceremonial activity, and would have required relatively minimal labour to construct and maintain (McCoy et al. 2011). The number and scale of these heiau suggests worship at these sites was predominantly concerned with the incorporation of religious ideals into concepts of management and agricultural productivity at the familial level, creating a causative link and legitimization between religion, agriculture and management.

The second category of *heiau* is related to restricted ceremonial activities which were held exclusively by priests and high chiefs (Valeri 1985). These structures, whilst more infrequent, are the most identifiable on the landscape due to their monumental design and conspicuous placement. Valeri (1985) suggests that the primary concern regarding the construction and utilisation of this style of *heiau* was in reinforcing the infallibility of hierarchy and its legiti-

mization through restricted religious practice. Both categories of *heiau* are associated with *ahupua'a*, linking the religious, political, territorial and agricultural aspects of society.

In the LKFS, *ahupua'a* were social and political land divisions integral to the management of production (see Figure 1). Ladefoged *et al.* (2008) demonstrated that in years of average or better rainfall *ahupua'a* had the potential to produce substantial surpluses which exceeded the needs of local populations. These surpluses were in part stored or fed to livestock (see Dye 2014; Ladefoged 2014), but a large proportion would have served as tribute to the elites of Kohala and elsewhere to fund religious and military activities.

LKFS ahupua'a and heiau spatial and temporal patterning

On the basis of the names and spatial relationships between *ahupua'a* boundaries, Ladefoged & Graves (2006) identified a temporal succession for the LKFS in which the *ahupua'a* units documented in the mid-nineteenth century were part of increasingly larger geographic units as one regresses through time (Figure 2). This scheme postu-

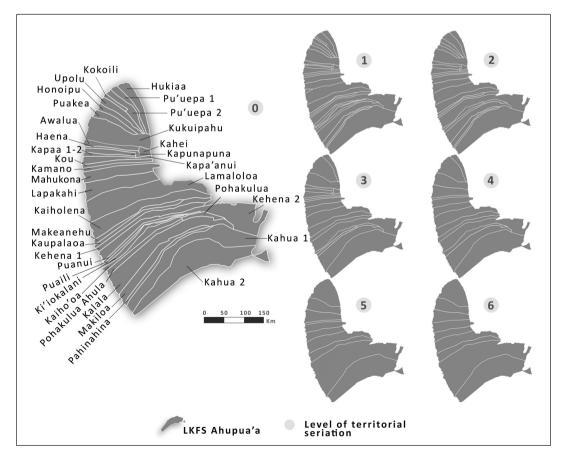


Figure 2. Ladefoged and Graves' (2006) seven levels of LKFS *ahupua'a* division (from youngest to oldest, Levels 0 to 6), based on historical and hierarchical relationships

lates a scenario in which arable land and territories were divided into smaller spatial units as time progressed. Reconstructing *ahupua'a* boundaries with reference to both USGS maps and a GPS survey of archaeologically-delimited walls and trails, a relative chronology of territorial units was deduced from the names, intersections, and overlays of the historically defined *ahupua'a* boundaries (see Ladefoged & Graves 2006 for details). This resulted in the identification of seven Levels (from youngest to oldest, o–6) of hierarchical and historical *ahupua'a* division (see Figure 2).

According to this scheme, Level five and six represents the earliest stage of *ahupua*'a reorganisation (Figure 2). Partitioning of the oldest territories involved either the division of land with similar boundary orientations or the full bifurcation of land-units to create smaller units, from nine land-parcels during Level six to 11 units at Level five. The following Level three and four divisions consisted of the partial bifurcation of land parcels, followed by the capping and bounding of upslope terrain, with 15 parcels at Level four becoming 19 *ahupua*'a at Level three. Level three is followed by the subsequent cutting-out of sections from within previous territories (Levels two, Figure 2), producing 25 parcels of land. The more recent episodes of *ahupua'a* restructuring are evident from the shared derived names of 29 land-units at Level one subdivision. This practice of community level re-organisation eventually resulted in the creation of 35 *ahupua'a* (Level zero) that were documented in the mid-nineteenth century (Ladefoged & Graves 2006; see Level zero in Figure 2). These changes were linked to increasing population pressures, surplus production within processes of agricultural development, socio-political transformations and increasing managerial control.

Mulrooney & Ladefoged (2005) identified eight community-level *heiau* spatially associated with five *ahupua'a* in the southern LKFS (i.e., Kalala, Makiloa, Pāhinahina, Kahua 1 and Kahua 2) (Figure 3). These *heiau* were located either in the centre or on the border of each related *ahupua'a*. Mulrooney & Ladefoged (2005) performed a seriation analysis, dividing the *heiau* into four stylistic classes and, in conjunction with the territorial dynamics noted by Ladefoged & Graves (2006), defined five temporal phases. The earliest phase involved the construction of three *heiau* from seriation Groups one and two that spatially correlated to Ladefoged & Graves' (2006) Level four land division and the separation of Kalala from the area to

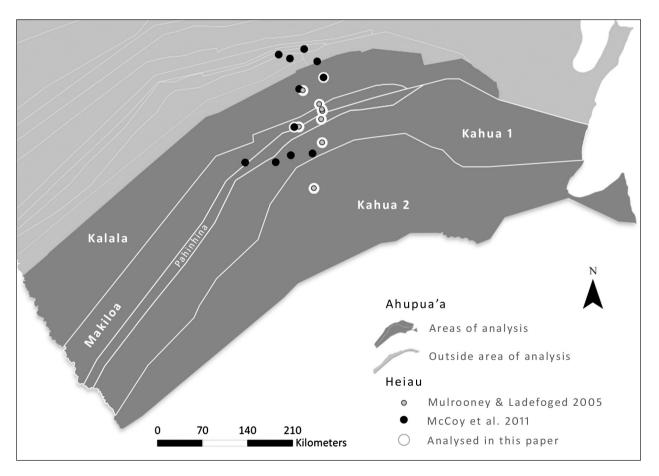


Figure 3. *Heiau* identified by Mulrooney and Ladefoged (2005) and McCoy *et al.* (2011) in the southernmost zone of the LKFS. *Heiau* symbols with white outer ring indicate temples selected for viewshed (VS) analysis in this paper.

the south (consisting of Pāhinahina, Kahua 1 and Kahua 2). The second temporal phase included the construction of *heiau* assigned to seriation Group two that was spatially correlated with the division of Pāhinahina from Kahua. Following this, the third temporal phase involved the construction of a Group three heiau that was spatially correlated with the cutting out of Makiloa from Kalala (also part of the Level two land divisions). The fourth phase involved the introduction of another seriation Group three heiau spatially correlated with the separation of Kahua 1 and Kahua 2 (Level two). The fifth and most recent phase involved the construction of two Group four heiau and spatial in-filling within Makiloa and Kalala. Mulrooney & Ladefoged's (2005) chrono-seriation forms a stylistically-defined temporal framework that directly couples the progressive fragmentation of community-level land-units with their respective heiau. This coincidence between the two independent temporal datasets boosts our confidence in the heiau seriation and land-division chronology.

Recently, McCoy et al. (2011) extended Mulrooney & Ladefoged's (2005) heiau analysis by increasing the sample size from eight to nineteen heiau across a greater range of ahupua'a (see Figure 3). They also refined the temporal framework of heiau construction in relation to landunit organisation with the addition of radiocarbon ages derived from the basal layers of eight heiau (McCoy et al. 2011: Table 2). Of these, six were sampled from Mulrooney & Ladefoged's (2005) original heiau dataset. McCoy et al.'s (2011) architectural seriation differed from Mulrooney and Ladefoged in the attributes they considered stylistically and temporally linked. With the addition of basally linked ¹⁴C determinations and a slightly different stylistic seriation, McCoy et al. (2011) identified four chronologically bound stylistic groups (i.e., Style A to D). While the larger sample set of McCoy et al. (2011) produced a more refined temporal framework spanning from AD 1474 to AD 1819, there was limited re-ordering of heiau from the original architectural seriation carried-out by Mulrooney & Ladefoged (2005). The reclassification of two heiau (the most recent Group four heiau [KAL-25 and MKI-122] into the earlier Style B) along with the addition of new heiau to the sample mark the only two differences in the seriations of McCoy et al. (2011) and Mulrooney & Ladefoged (2005).

While constructing temporal and spatial frameworks for both *heiau* and *ahupua'a* within the LKFS has been a major focus of previous work, the manner in which the religious infrastructure assimilated the increasing visual presence of *heiau* across a steadily segmenting landscape remains to be explored. In the following we investigate the materialization of production management and the intentional construction of religious features in relation to the naturally and socially defined environment. We present an analysis of the spatial and temporal relationships between religious structures and community-level *ahupua'a* via a GIS-based viewshed analysis of *heiau* in the southern portion of the LKFS.

MATERIAL AND METHODS

We analyse the spatial and temporal patterning of ten heiau viewsheds. This includes the eight heiau originally described by Mulrooney & Ladefoged (2005) with the addition of two heiau recorded and described by McCoy et al. (2011; Table 1 and Figure 3). Our analysis is limited to the southernmost ahupua'a (i.e., Kalala, Makiloa, Pāhinahina, Kahua 1 and Kahua 2, see Figures 1 and 3) of the LKFS, as this is the original area that Mulrooney & Ladefoged (2005) focused on and where we have the most complete data. The southernmost ahupua'a differ from other ahupua'a in their relatively higher elevations and distance from the coast. These factors were influential in the relatively late agricultural development of the area (see Ladefoged & Graves 2008; Ladefoged et al. 2011), and the patterning in heiau viewsheds in this area might be dissimilar to that found elsewhere in the LKFS or windward contexts. In our analysis we do not incorporate several additional heiau described by McCoy et al. (2011) as these were either outside our defined study area (i.e., KOL-1, KOL-2, KHO-1 and PHK-1), or were classified by us as either functionally ambiguous (i.e., кн1-4, кн1-6, кн1-7) or small religious features (MKI-130, KAL-27) functionally distinct from the community heiau that form the analysed dataset.

Of the ten *heiau* selected for analysis, eight have ¹⁴C ages associated with their basal layer that pre-date the construction of each overlying heiau by a short time (Mc-Coy et al. 2011; Table 1). The seriation of the heiau dataset is based on nine morphological and diagnostic traits originally identified by Graves & Cachola-Abad (1996:23), modified and used by Mulrooney & Ladefoged (2005), and adapted by McCoy et al. (2011). Such architectural traits include the presence of a platform, upright stones, a terrace, and/or notching (Table 1). McCoy et al.'s (2011) analysis resulted in the creation of four temple classes which were subsequently labelled in temporal order from A-D (see Table 1). We analyse the viewsheds of *heiau* within this temporal framework, both in relation to the dynamic fragmentation of resident and adjacent ahupua'a, and the community-level reorganisation that this implies. A diachronic assessment is carried out of the degree of visual impact that each temple structure and stylistic unit asserts on the surrounding landscape, and how this potentially influenced the placement of their construction, their continued use, and possible remodelling over time.

Viewshed analyses are employed in studies seeking to understand the observers' perspective both from and of the archaeological structure in relation to the wider landscape. This provides a means of assessing how visual accessibility, prominence and impact influenced past spatial structuring (see Llobera 2001, 2003, 2011 for reviews). In this paper we use this method for the first time in studies of Hawaiian religion and agriculture to assess the spatially visual interplay between *heiau* and *ahupua'a* and how this changed over time in a shifting territorial and socio-po-

Table 1. Following McCoy et al.s (2011) stylistic and temporal seriation, herau included in this analysis as identified by	
McCoy et al. (2011) and Mulrooney and Ladefoged (2005) are listed temporally by style, with architectural attributes indi-	
cated and alternative ID numbers and temporal associations (see McCoy et al. 2011: Table 2 for details).	

Style	Heiau ID*	Original heiau ID**	Platform	Upright stones	Terrace	Courtyard	Notch	Temporal association*
D	PHH-1	H7			×			post-1680
D	KAL-24^				×			post-1680
	KH2-2^	H2			×	×		post-1647
С	MKI-123^	H5		×	×	×	×	post-1647
	KH1-3^	H1		×	×	×	×	post-1647
	MKI-125^			×	×	×		post-1522
в	KAL-25	H4		×	×	×		post-1522
D	MKI-124^	H8		×	×	×		post-1522
	MKI-122^	H6		×	×	×		post-1522
Α	KAL-26^	H3	×					post-1474

* McCoy et al. 2011

** Mulrooney & Ladefoged 2005

^ Heiau with basally associated radiocarbon ages (see McCoy et al. 2011 for details)

litical system. Individual *heiau* were represented by a single, centrally positioned observer-point, set within a 1.2 m resolution digital elevation model derived from airborne LiDAR (Light Detection and Ranging) data (see Asner *et al.* (2007) and Ladefoged *et al.* (2011) for details of the Li-DAR dataset). Each observer point was assessed against surrounding elevations to determine which cells of the processed area were observable from the *heiau* viewpoint (e.g., Figure 4). Here, 'viewshed' is the area of visibility from each *heiau* over the surrounding terrain. The main focus of our analysis is on the visual relationship between religious administration and the restructuring of community level agriculture within the upland field system of leeward Kohala. For this reason, the extent of each viewshed was constrained to a radius of 1 km with a maximum area of 3.14 km². Creating fixed area viewsheds of 3.14 km² enables the quantitative comparison of *heiau* viewsheds and accounts for the varying proximity of *ahupua'a* boundaries from *heiau*. A vertical offset of 3 m was allocated to each *heiau* point to overcome the effects of micro-topography

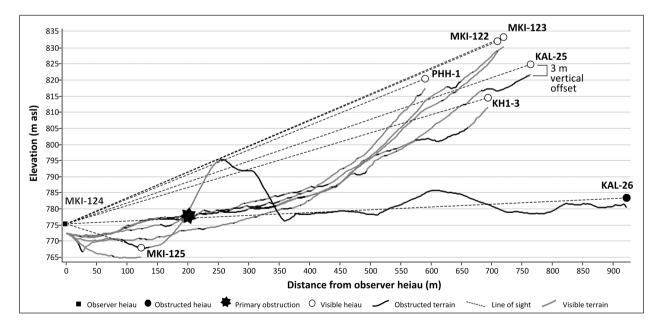


Figure 4. Line-of-sight example showing how oscillating topography using LiDAR. The set height of the archaeological structures under analysis can affect the observable viewshed of *heiau* (MKI-124) and potential inter-visibility between temples depending on their horizontal and vertical positions in the LKFS.

whilst still retaining topographic and geographic integrity. This offset also simulates the possible height of towers or other structures associated with the rock foundations of heiau. These measures focus the analysis to a scale that ties the ideological influence of *heiau* to production within territorial units at the community-level of organisation. To determine the inter-visibility between heiau, line-of-sight was calculated with observer and target points given vertical offsets of 3 m above ground level, allowing for reciprocal views between heiau (see Figure 4). Further to this, visual overlap and in-filling of earlier heiau Style groups by subsequent Styles were quantified. Visual overlap was assessed by sequentially dissolving visibility coverages of Styles that precede the group in question as well as dissolving all Style views (including the younger Style under consideration). The sum of the preceding groups and the subsequent Style was subtracted by the dissolved view of all Styles. The resulting value provides the amount of overlapping view between preceding and subsequent Styles for each relevant level of ahupua'a division. This overlapping

provides an indication of the extent to which *heiau* were constructed to enhance their visual impact on highly productive agricultural land.

Visual in-filling of associated (level specific) *ahupua'a* was determined by calculating the amount of novel terrain in each *ahupua'a* visible to a subsequent Style, not observed by earlier Style groups. This was achieved by subtracting the overlap from the dissolved visual coverage of the most recent Style under assessment.

It is possible that the greatest area of visibility for *heiau* will occupy the structure's local vicinity, and decrease as distance from this origin point increases. This was tested by keeping area constant, while distance from a central position was increased in varying increments. Multiple buffer rings were produced in ArcMap that radiate concentrically from each *heiau* to a maximum radius of one kilometre. Each ring zone is of equal area (0.79 km²) while the individual rings vary in width as distance increases (i.e., individual bands equal 0–0.5 km, 0.5–0.7 km, 0.7–0.9 km and 0.9–1 km in distance, e.g., Figure 5, Table 2). This

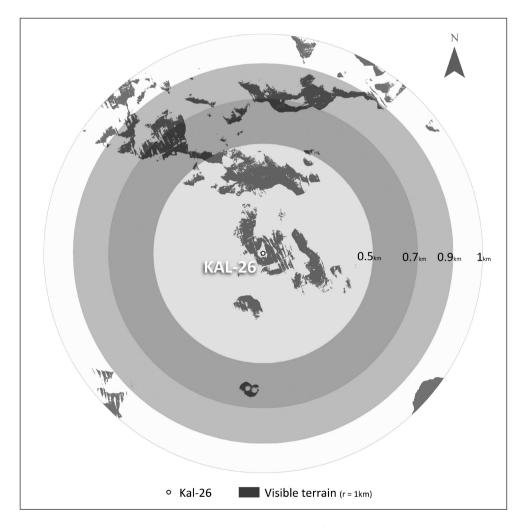


Figure 5. Multiple buffer ring example. Each ring is of equal area (0.8 km²) and radiates out from the central position of an individual *heiau* (in this case KAL-26, Style A), to a maximum radius of 1 km (i.e., 0.5 km, 0.7 km, 0.9 km, 1 km).

Table 2. The percentage of visibility attained by each heiau across four buffer rings of equivalent area (0.8 km²), increm	enting
<i>in distance from the centre point (heiau location) out (buffer ring 1=0.5 km, 2=0.7 km, 3=0.9 km, 4=1 km).</i>	

			Buffer rings					
		One	Two	Three	Four			
Style	Heiau	0–0.5 km (%)	0.5–0.7 km (%)	0.7–0.9 km (%)	0.9–1.0 km (%)	Total (%)		
Α	KAL-26	45	15	21	20	100		
	KAL-25	74	16	7	3	100		
в	MKI-122	47	26	15	12	100		
Б	MKI-124	31	33	25	12	100		
	MKI-125	27	31	27	16	100		
	KH2-2	34	28	20	18	100		
С	KH1-3	40	26	21	13	100		
	MKI-123	48	24	18	10	100		
D	PHH-1	50	19	16	15	100		
	KAL-24	46	36	11	7	100		

provides a means of testing whether the area of attainable viewshed decreases as the distance from each respective *heiau* increases. This also seeks to illustrate whether the variable distribution of *heiau* visibility across *ahupua'a* is simply a reflection of *ahupua'a* size, or the excursive prioritisation of *heiau* visibility into adjacent areas.

RESULTS

The results indicate that the area and distribution of *heiau* visibility between and within style types and across resident and neighbouring *ahupua'a* are highly variable. However, a notable pattern exists between the positioning of *heiau* on the LKFS landscape in relation to *ahupua'a* reorganisation through time.

Heiau viewsheds and cumulative area per heiau Style type

Table 3 shows the area and percentages of visibility individual heiau present within their Style groups. The earliest Style group A consists of the smallest number of heiau (n=1). Heiau KAL-26 yields the second smallest area of visibility (0.24 km²) only after Style B's heiau KAL-25 (0.11 km²; Table 3). Further to this, only eight per cent of каL-26's maximum potential viewshed area (3.14 km²) is realized (Table 4, see also Figure 6). The visual coverage of KAL-26 extends northward with 54 per cent of this falling within the heiau's ahupua'a of origin-Kalala-with a similarly large degree of observable terrain (43 per cent) further extending across into the northern ahupua'a of Pohakulua (see Table 5 and Figure 6). Given the large size of Kalala at the time of Style A's construction (21.54 km² during Level six land division; see Table 5 and Figure 2) and the relatively restricted extent of KAL-26's view, it would appear that the position of KAL-26 was not intendTable 3. *The area* (*km*²) *and percentage of visibility from individual* heiau *in each style grouping together with the total area of visibility for each style.*

Style	Heiau	Visible Area (km ²)	Total (km ²)	Heiau visibility per style (%)
Α	KAL-26 (H3)*	0.24	0.24	100
	KAL-25 (H4)	0.11		6
в	MKI-122 (H6)*	0.44	1.72	26
D	MKI-125*	0.73		43
	MKI-124 (H8)*	0.44		25
	MKI-123 (H5)*	0.44		30
С	KH1-3 (H1)*	0.59	1.48	40
	KH2-2 (H2)*	0.45		30
D	KAL-24*	0.83	1.36	61
0	PHH-1 (H7)	0.53	1.50	39

Table 4. Percentage of heiau visibility that exists within each of their maximum VS areas (3.14 km², radius = 1 km).

Style	Heiau	Area of visibility (km²)	Percentage of visible VS area (%)
Α	KAL-26	0.24	8
	KAL-25	0.11	3
В	MKI-122	0.44	14
D	MKI-125	0.73	23
	MKI-124	0.44	14
	MKI-123	0.44	14
С	KH1-3	0.59	19
	KH2-2	0.45	14
	KAL-24	0.83	26
D	PHH-1	0.53	17

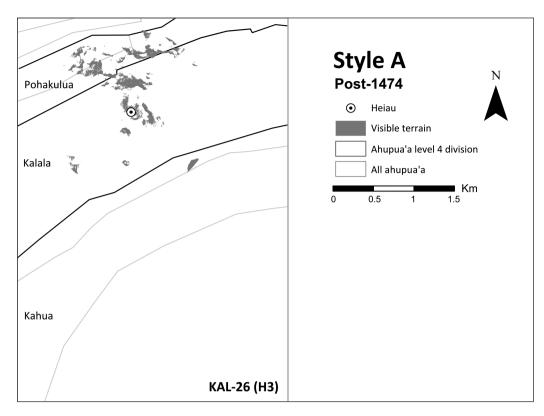


Figure 6. Style A visibility depicted against the earliest stage of ahupua'a organization (Level 4).

ed to maximise coverage south of Kalala, but the focus was northward, with Style A's view limited to within the local boundaries of Kalala and the immediately adjacent northern *ahupua'a* of Pohakulua Ahula (see Figure 6 and Table 5).

Style B heiau are concentrated on opposite sides of the Makiloa boundary (Figure 7; McCoy et al. 2011), which are associated with the Level two reorganisation of Kalala and Kahua into the smaller spatial units of Makiloa and Pāhinahina *ahupua'a* (Ladefoged & Graves 2006; Figure 2). This style presents the greatest number of *heiau* (n=4) as well as the largest cumulative viewshed (1.72 km², 36 per cent; Table 6, Figure 8), with MKI-125 accounting for the majority (43 per cent) of this cumulative visibility (see Table 3). The combined viewshed of Style B extends across all immediately adjacent ahupua'a, with all heiau obtaining variable degrees of coverage within Makiloa (see Figure 7 and Table 5b). Individually, only the visual scope of heiau KAL-25 falls predominantly within its ahupua'a of origin (76 per cent: see Table 5b) - Kalala. All Style B heiau located within Makiloa are inter-visible (i.e., мк1-122, мк1-124 and MKI-125). Moreover, only two per cent of Style B's total view overlaps Style A, whereas 98 per cent of Style B obtains novel visual coverage within areas of Kalala not observed by the earlier Style A heiau KAL-26 (Table 7 and Figure 9). As a whole, Style B's view of the surrounding level two landscape attains 99 per cent coverage of terrain not observed by earlier Style A heiau KAL-26, ranging

29

further south into the newly formed *ahupua'a* of Makiloa, Pāhinahina and Kahua (Table 7 and Figure 9).

After Style B, Style C (Figure 10) has the second largest cumulative viewshed in the dataset (1.48 km²; see Table 6, Figure 8). However, Style C heiau (n = 3) are less variable in visual coverage, sharing relatively similar amounts of visibility between heiau (Table 3 and Figure 10). For instance, while KH1-3 attains the largest coverage of observable area in this style (0.059 km², 40 per cent), it accounts for only 10 per cent more visibility than MKI-123 (30 per cent, 0.044 km²) and кн2-2 (30 per cent, 0.045 km²: see Table 3). Due to the position of KH2-2 and KH1-3 within Kahua 1 and 2, Style C is linked with Level zero ahupua'a reorganisation during which time Kahua was divided into Kahua 1 and 2 (see Figure 2). Their central positions within the southern *ahupua'a* expand the visual range of previous Styles, while MKI-123's position within Makiloa adds to the increasing density of *heiau* within this land-unit that began with Style B. When the percentage of visual overlap and 'in-filling' between Style C and the earlier Styles A and B are quantified, a historical connection is suggested in addition to the general southward expansion of novel viewshed into newly formed territories (see Table 8 and Figure 11). This expansion is exemplified by Style C's visual incursion into the southernmost Level zero ahupua'a, with 86 per cent of Kahua 1 and 98 per cent of Kahua 2's terrain captured with only minimal visual overlap (i.e., Kahua 1, 14 per cent overlap and Kahua 2, two per cent overlap: Table

Table 5. Series of tables arranged by Style and associated ahupua'a division level presenting the total area of each ahupua'a (km²) and the percentage of viewable terrain individual heiau obtain in each ahupua'a during time of temple construction. Shaded cells indicate the origin ahupua'a of each heiau. Cells framed by a dark grey border for each heiau indicate the most visible ahupua'a.

	Ahupua'a (Level 2)	Area (km ²)	KAL-26 (%)	-		
	Pohakulua	7.92	43	-		
Style A	Kalala	21.54	54	-		
	Kahua	41.60	4	_		
	Total	71.06	100	_		
				-		
	Ahupua'a (Level 2)	Area (km ²)	KAL-25 (%)	MKI-125 (%)	MKI-124 (%)	MKI-122 (%)
	Kaihooa	3.39	0	0	0	0
	Pohakulua Ahula	3.15	0	0	0	0
	Pohakulua	1.38	0	0	0	0
Style B	Kalala	15.10	76	28	0	16
	Makiloa	6.44	21	12	8	21
	Pāhinahina	2.78	2	18	29	27
	Kahua	38.82	0	42	63	36
	Total	71.06	100	100	100	100
					·	
	Ahupua'a (Level 0)	Area (km ²)	MKI-123 (%)	KH1-3 (%)	KH2-2 (%)	
	Kaihooa	3.39	0	0	0	
	Pohakulua Ahula	3.15	0	0	0	
	Pohakulua	1.38	0	0	0	
Style C	Kalala	15.10	18	5	0	
Style C	Makiloa	6.44	22	15	0	
	Pāhinahina	2.78	27	12	0	
	Kahua 1	16.08	32	55	3	
	Kahua 2	22.74	0	14	97	
	Total	71.06	100	100	100	
	Ahupua'a (Level 2)	Area (km ²)	KAL-24 (%)	PHH-1 (%)		
	Kaihooa	3.39	1	0		
	Pohakulua Ahula	3.15	3	0		
	Pohakulua	1.38	7	0		
Style D	Kalala	15.10	78	8		
	Makiloa	6.44	7	19		
	Pāhinahina	2.78	4	20		
	Kahua	38.82	0	53		
	Total	71.06	100	100		

8 and Figure 11). Visual overlap of Style C with respect to Style B increases notably towards the north from Kahua 1 to Kalala, reinforcing a historical connection with earlier religious structures and their associated agricultural lands. In summation, Style C yields higher percentages of visual coverage over novel terrain (87 per cent) compared to internal overlap in visibility (13 per cent) and is visually linked to Style B as well as all Level zero ahupua'a (Table 8 and Figure 11). This continues the apparent trend of retaining a historical association between preceding heiau, their related ahupua'a and newly established territories. It also visually expands the network of socio-political and religious influence by constructing temples in locations that capture a greater visual range over newly formed agricultural land units.

The youngest Style, D, accounts for both the second smallest number of heiau (n=2) and cumulative viewshed (28 per cent) after Style A (Table 6, Figure 8), with KAL-24

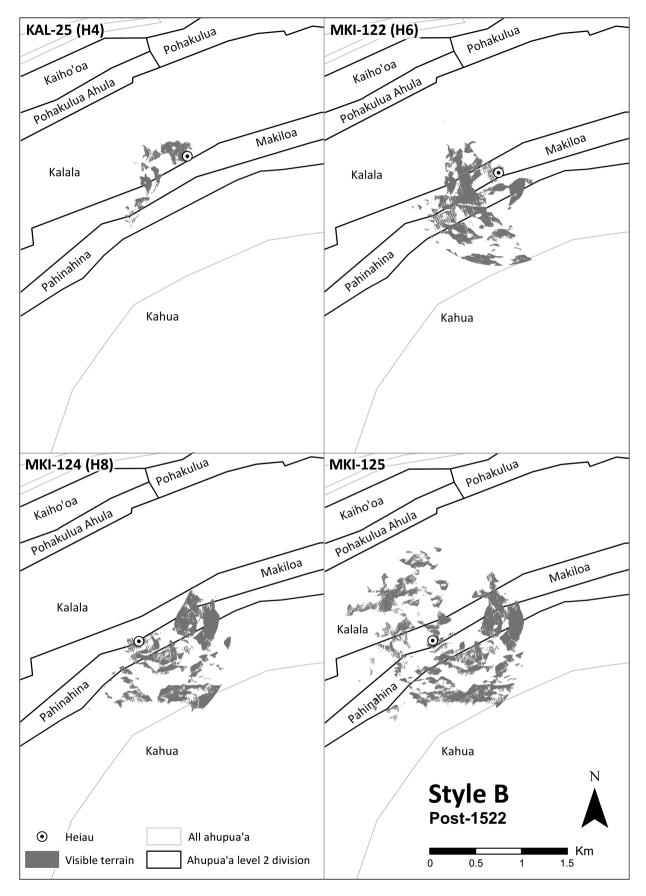


Figure 7. Style B visibility depicted against the Level 2 *ahupua'a* organization.

Table 6. Average and cumulative visibility per Style and thepercentage of visible coverage each Style obtains of the entiresample sets viewable terrain.

Heiau style	Heiau no.	Average visibility (km ²)	Total visibility (km²)	Style visibility in entire VS (%)
Α	1	0.24	0.24	5
В	4	0.43	1.72	36
С	3	0.49	1.48	31
D	2	0.68	1.36	28
Total			4.80	100

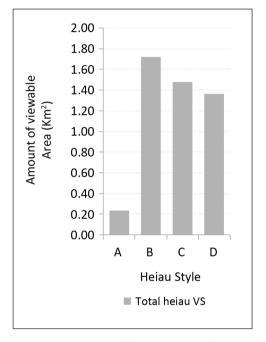


Figure 8. Cumulative total of *heiau* visibility for each *heiau* style.

representing 61 per cent of heiau visibility within this style (Table 3 and Figure 12). Kal-24 and PHH-1 are spatially disparate compared to heiau in Styles B and C, with KAL-24 located northeast and upslope of PHH-1 (Figure 12). Kal-24 presents a viewshed that is predominantly concentrated (78 per cent) within the boundaries of Kalala (Table 5) and, despite its extensive visual coverage (0.83 km²; Table 4), attains limited inter-visibility with other heiau (i.e., with a 3 m vertical offset Style A's KAL-26 is the only heiau visible from Kal-24). This pattern is exemplified in Table 9, which shows that 90 per cent of Style D's visual coverage in Kalala is of novel terrain not previously observed from heiau in Style's A, B or C (also see Figure 13). Taken together, this suggests that the primary function of KAL-24 was to capture areas under-exploited by previous styles, thereby expanding visibility across Kalala's later subdivisions rather

Table 7. Comparison between the percentage of Style B visibility overlapping previously observed Level 2 territory of Style A and the percentage of novel terrain visible to Style B, 'in-filling' areas of Level 2 ahupua'a not observed by Style A.

Style B (Level 2)	Ahupua'a	Overlap (%)	In-filling (%)	Total (%)
	Kalala	2	98	100
	Makiloa	0	100	100
	Pāhinahina	4	96	100
	Kahua	0	100	100
	Total	1	99	100

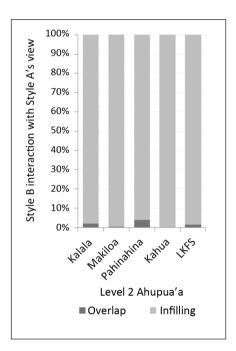


Figure 9. Hundred percentage stacked column graph depicting the percentage of Style B's total view that overlaps individual *ahupua'a* terrain already visible from Style A *heiau* (KAL-26) as well as areas of *ahupua'a* infilled by Style B's visibility coverage that are not observed by Style A.

than attain a visual link with preceding *heiau*. In contrast, PHH-1 was constructed close to Style B and C *heiau* in a relatively central position within Pāhinahina and presents a viewshed distribution that extends across the northsouth axis of Pāhinahina and neighbouring *ahupua'a* (i.e., Makiloa and Kalala, and Kahua; see Figure 12, Table 5d). Kahua is the most visible *ahupua'a* from PHH-1, capturing 53 per cent of its total viewshed (Table 5d). Within PHH-1's viewshed radius, only the northernmost *heiau* KAL-26 and KAL-25 are visually blocked from its position due to their low-lying positions together with topographic obstruction. The high levels of inter-visibility between PHH-1 and *heiau* of preceding Styles B and C are indicated by the percentage of overlap in the neighbouring *ahupua'a*

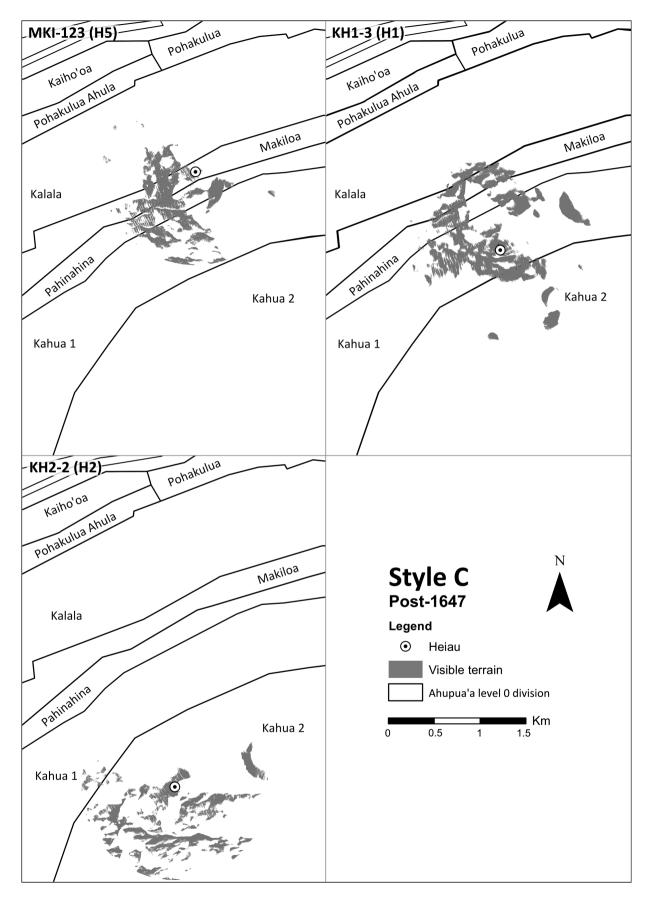


Figure 10. Style C visibility depicted against the Level O *ahupua'a* organization.

Table 8. Comparison between the percentage of Style C visibility overlapping the previously observed territory (Level o) of Style A and B and the percentage of novel terrain visible to Style C, 'in-filling' areas of Level o ahupua'a not observed by the combined earlier Styles A and B.

	Ahupua'a	Overlap (%)	In-filling (%)	Total (%)
	Kalala	89	11	100
	Makiloa	84	16	100
Style C (Level 0)	Pāhinahina	86	14	100
	Kahua 1	60	40	100
	Kahua 2	3	97	100
	Total	45	55	100

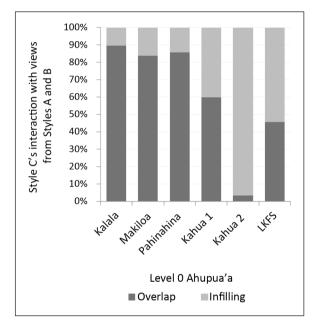


Figure 11. Hundred percentage stacked column graph depicting the percentage of Style C's total view that overlaps individual *ahupua'a* terrain already visible from Style A and B *heiau* (KAL-26) as well as areas of *ahupua'a* infilled by Style C's visibility coverage, not observed by preceding Style groups.

of Makiloa (59 per cent), Pāhinahina (82 per cent) and Kahua (88 per cent, see Table 9 and Figure 13). The expansive view that PHH-1 commands (0.53 km²) of terrain that extends between its point of origin and each viewable *heiau*, suggests the prioritisation of a strong visual link between this temple structure and Pāhinahina's preceding parent *ahupua'a* (Kahua and to a lesser degree Makiloa) and neighbouring *heiau*. These contrasting viewsheds are reminiscent of Style C's *heiau* configuration, with isolated maximising coverage yielded by KH2–2 and the overlapping visual distributions and central positions of MKI-123 and KH1–3. Together, the *heiau* viewsheds of Style C and D expand the network of inter-visibility initiated by Style B across the southern *ahupua'a* of LKFS.

Style D heiau PHH-1 is related to the formation of Pāhinahina from Kahua, which is associated with the second level of territorial grouping presented by Ladefoged & Graves (2006). However, if the timing of this association as well as the territorial division itself proves to be correct (see Figure 2), then the construction of the youngest Style D heiau would relate to the same divisional series associated with Style B, which occurred prior to Style C's Level zero heiau construction. As the scheme presented by McCoy et al. (2012) establishes a direct link between architectural seriation and radiocarbon data, it likely represents the most accurate temporal organisation of *heiau* groupings that we currently have at hand, suggesting that the ahupua'a sequence initially proposed by Ladefoged & Graves (2006) is in need of refining. Here we argue that the timing of the partitioning of Pāhinahina from Kahua be shifted to Level zero reorganisation. The spatial position of рнн-1 within Pāhinahina and the temporal placement of Style D after the construction of Style C heiau suggests that Pahinahina also formed after Kahua's division into two land-units, Kahua 1 and Kahua 2. This would associate Style D with the same land division level as Style C post-dating this group rather than preceding it. This more refined sequence is reflected in the spatial pattern of visual overlap and infilling, where PHH-1 visibility mainly overlaps previous Style viewsheds in Pāhinahina (84 per cent) and Kahua 1 (91 per cent; see Table 10 and Figure 14), suggesting visual connection between this temple, Style C and the parent ahupua'a Kahua 1.

Presented as a series of viewshed interactions, Figure 15 qualitatively emphasises the degree of visual overlap between all *heiau* Style groups. High levels of overlapping visibility are concentrated centrally due to the number and proximity of *heiau* in this area. It would appear that the construction site for *heiau* (i.e., MKI-122, -123, -124, -125, KH1-3 and PHH-1) was selected, in part, to express a localised visual presence while also contributing to the superimposition of previously established relationships between *heiau* and *ahupua'a* over time. Such a network of inter-visibility would reinforce the link between these community-level territories, legitimising socio-political hierarchy while reinforcing religious infallibility in an area with small managerial land units.

When all style viewsheds are assessed together across the landscape, an almost continuous network of inter-visibility is observed, beginning to the north of Kahua 1 and stretching across the southernmost *ahupua'a* of the LKFs landscape (e.g., Figure 15). It is worth noting that only five of the assessed *heiau* have their greatest area of visibility in their *ahupua'a* of origin, whilst the other five occupy adjacent areas (Table 5). In the case of Style B, the apparent prioritisation of observable land in adjacent *ahupua'a* could be interpreted as a reflection of the relatively narrow and generally smaller areas that make up the origin *ahupua'a*

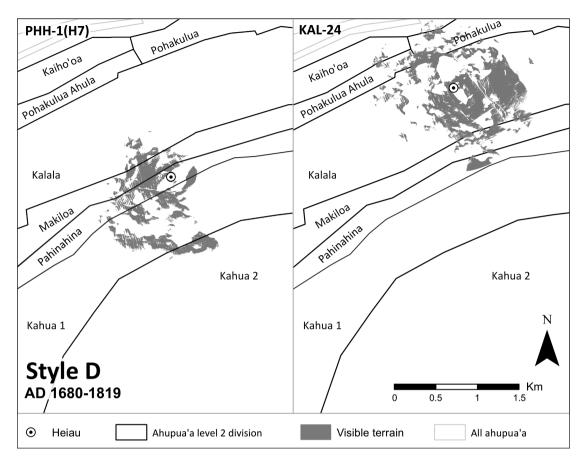


Figure 12. Style D visibility depicted against the Level 2 ahupua'a organization.

Table 9. Comparison between the percentage of Style D visibility overlapping the previously observed territory (Level 2) of Style A, B and C and the percentage of novel terrain visible to Style D, 'in-filling' areas of Level 2 ahupua'a not observed by the combined earlier Styles A, B or C.

	Ahupua'a	Overlap (%)	In-filling (%)	Total (%)
	Kiiokalani	6	94	100
	Kaihooa	27	73	100
	Pohakulua Ahula	8	92	100
Style D (Level 2)	Kalala	10	90	100
(200012)	Makiloa	59	41	100
	Pāhinahina	82	18	100
	Kahua	88	12	100
	Total	39	61	100

Makiloa (6.44 km²) and neighbouring Pāhinahina (2.78 km²) compared to Kalala (15.10 km²) and Kahua (38.82 km²) (see Table 5b and Figure 7). However, when viewsheds are evaluated by means of incremental buffer rings, with area kept constant with increasing distance from each respective *heiau* (i.e., each ring zone [0-0.5 km, 0.5-0.7 km, 0.7-0.9 km, 0.9-1 km] equates to the same area of

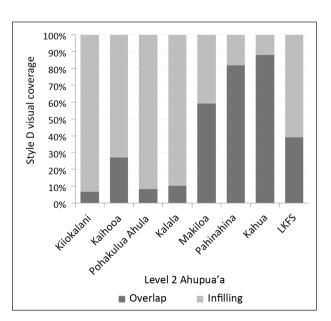


Figure 13. Hundred percentage stacked column graph depicting the percentage of Style D's total view that overlaps individual Level 2 *ahupua'a* terrain already visible from Style A, B and C *heiau* (KAL-26) as well as areas of *ahupua'a* infilled by Style D's visibility coverage, not observed by preceding Style groups.

Table 10. Comparison between the percentage of Style D visibility overlapping the previously observed territory (Level o) of Style A, B and C and the percentage of novel terrain visible to Style D, 'in-filling' areas of Level o ahupua'a not observed by the combined earlier Styles A, B or C.

	Ahupua'a	Overlap (%)	In-filling (%)	Total (%)
	Kiiokalani	6	94	100
	Kaihooa	27	73	100
	Pohakulua Ahula	31	69	100
	Pohakulua	41	59	100
Style D (Level 0)	Kalala	10	90	100
(2000)	Makiloa	59	41	100
	Pāhinahina	84	16	100
	Kahua 1	91	9	100
	Kahua 2	74	26	100
	Total	41	59	100

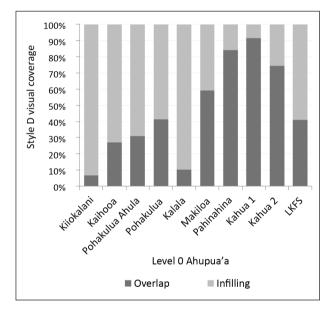


Figure 14. Hundred percentage stacked column graph depicting the percentage of Style D's total view that overlaps individual Level O *ahupua'a* terrain already visible from Style A, B and C *heiau* (KAL-26) as well as areas of *ahupua'a* infilled by Style D's visibility coverage, not observed by preceding Style groups.

o.8 km²; Figure 5; Table 2), an unexpected pattern is observed. Contrary to the expectation that visibility will decrease as distance increases (see *Material and methods*), the viewsheds of Style B *heiau* MKI-124 and MKI-125 yield distributions that increase with distance away from the observer, predominantly between buffer rings one and three (0.5–0.7 km, within ring two, Table 2). This spread of viewable terrain suggests a need to establish a visual link with neighbouring territories.

The combined viewshed expressed by each Style presents a biased pattern over time (see Table 6, Figures 8 and 16), with the amount of observable terrain reflecting the number of heiau within each Style. However, analysing the data in terms of average view per *heiau* within a given Style changes the observable pattern, indicating an increase in average viewable area over time (Table 6 and Figure 16). This is evinced by Style B which, while presenting the largest number of *heiau* in the dataset (see Table 2), also showcases the second smallest average viewshed per *heiau* (0.43 km²) (see Table 6, Figure 16). With the exception of Style A, the overall pattern shows a negative correlation between the number of *heiau* and the average size of observable area per heiau (Figure 16). This result suggests that over time the positioning of *heiau* in the LKFS landscape was conducted with a mind towards maximising visibility over a greater area.

DISCUSSION

Visibility from and between heiau in relation to surrounding agricultural divisions provides insight into changing approaches in construction and site selection. This includes the way communities interacted with heiau and how ahupua'a ties were reiterated through the genealogical inter-linking of various temples. Even though limited sample size presents a statistically insignificant result, a measurable increase in the average levels of viewable area over time is nonetheless observed (see Figure 16). Particularly, the minimal viewshed displayed by the oldest *heiau* (KAL-26) compared to the expansive views commanded by later temple structures (see McCoy et al. 2011:936, Figure 5). This potentially reflects a concerted change in the positioning strategy of heiau in response to changing socioeconomic contexts with the LKFS. The patterning of heiau visibility supports McCoy et al.'s (2011) observed shift from the relatively familial positioning and construction of Style A heiau to the more exclusive and authoritative structures in Style B. This latter strategy is clearly reflected in the network of visual superimposition and interlinking of heiau both within Style B as well as between this and later styles. An idea corroborated by the relatively small amount of viewable area per *heiau* within this style compared to Styles C and D, which demonstrates that the focus of these *heiau* was not to add large portions of viewable terrain to the network, but rather to create a consolidated network of socio-political influence and economic redistribution. From this we suggest that temple construction during this time was aimed at enhancing agricultural productivity within Makiloa while extending religious and sociopolitical standing in adjacent territories. Heiau construction within Makiloa, together with visibility extending out into adjacent ahupua'a, would have given Makiloa a high level of socio-political and religious prominence across the southern LKFS as heiau constructed within this land-

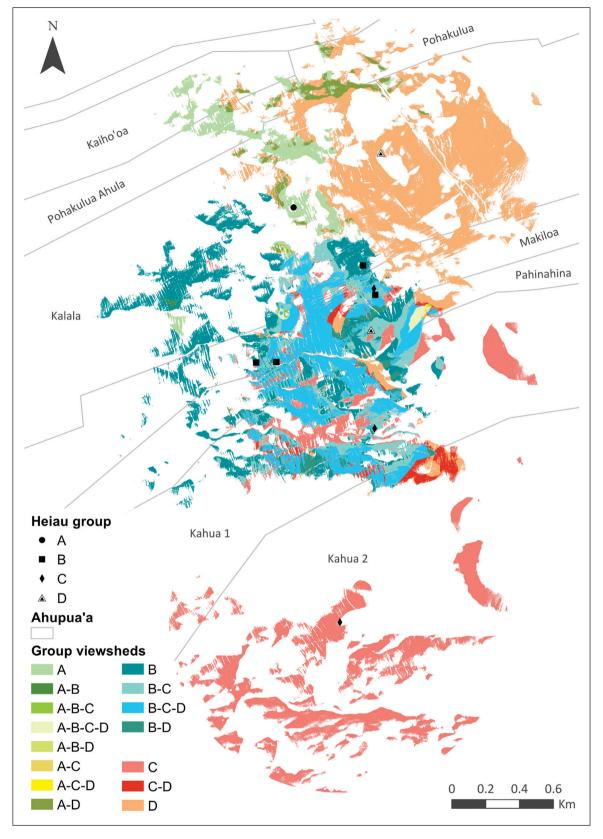


Figure 15. A Cumulative representation of visual overlap between different Style groupings across the LKFS case area. Overlapping visibility between Style viewsheds are depicted as gradients of specific colours: Green to yellow represents overlap interaction between Style A visual coverage and all forthcoming styles; Blue represents Style B and its interaction with Style's C and D; Variants of red equate to Style C through to D.

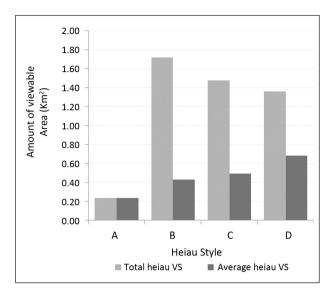


Figure 16. Average area visible compared to the cumulative total of *heiau* visibility for each *heiau* style.

unit were the most visually accessible. Visual prominence maintained old *ahupua'a* ties while visually influencing new, neighbouring communities, reinforcing religiousbased chiefly authority and resource management north and south of this relatively small territory.

Subsequent *heiau* construction is emblemized by Styles C and D, which are characterized by an associated mixture of infilling and the capturing of novel terrain as ahupua'a were divided into ever smaller parcels of land. Together, Style C and D demonstrate a shift away from the smaller, more localised management of community structures and agricultural resources towards a broadly economical mode of socio-geographic engagement, in which larger average views were achieved with fewer structures (Table 6 and Figure 16). This suggests that these later temples were constructed to serve as legitimizing foci for high level officials of relatively discreet managerial areas, and in addition, that these units of administration were formed over a large area. Kirch (2003:106) suggested similar patterning amongst the Kahikinui heiau which were positioned in places of prominence in order to command sweeping views across open territory, thus better exercising the visual expression of chiefly concerns over vast expanses. Whilst the southern LKFS *heiau* are not able to claim such dramatic views, the placement principle for these later heiau becomes evident as ahupua'a are more intensively subdivided into smaller land parcels. As the number of minor chiefs grew with the increase in smaller *ahupua'a* the importance of attaining unified control over resources by the ruling polity would have become more pertinent.

The variability in size between *heiau* is linked to varying levels of worship, with smaller structures characterised as hubs of economic redistribution and/or

community-level religious interaction, while the larger structures were reserved for the symbolically-charged religious ceremonies of the elite (Kolb 1992). The visual pattern presented here supports this correlation which, along with Valeri's (1985) two discrete kinds of worship, posits a general increase in temple size that is in turn reflected in the placement and visual impact of heiau in areas subject to intensive restructuring and reduction in parcel size over time (McCoy et al. 2011:936, Figure 5). Earlier Styles concentrated visibility locally (i.e., Style A heiau KAL-26 and Style B heiau KAL-25), indicating a familial focus in local productivity within large land parcels. This shifted to an apparent concern for the legitimisation and reinforcement of political and religious ambitions within the chiefly hierarchy, as is suggested by the increase in visual superimposition of temples over the same agricultural terrain already visible from previously constructed heiau (i.e., Style B, C [кн1-3 and мк1-123], and D [РНН-1]). As McCoy et al. (2011:934) note, ... the average size of temples changes little over the sequence; however, the maximum end of the range increases in Styles C and D. According to Kolb's (1997) size classes the change in size would represent the introduction of polity scaled temples'. The more recent construction of larger heiau (Styles C to D) appears to reflect the prioritisation of visual monumentality over familial interconnectivity by maximising visibility over a larger range via smaller numbers of *heiau*. While these later styles show a decrease in inter-visibility within their stylistic groups, they still retain a visual link with preceding ahupua'a. This suggests that a historical connection continued to be fundamental in the positioning and construction of heiau relative to resident and neighbouring ahupua'a. Nonetheless, the nature of religious influence and the means by which this was employed visually to link chiefly authority with resource control and prosperity shifted to a more dominant system of hierarchy over the community, at the visually monumental level.

CONCLUSION

Visibility analysis of each *heiau* within McCoy *et al.'s* (2011) relative temporal framework refines our understanding of the relationship and timing between heiau placement and the reorganisation of surrounding ahupua'a, while further elucidating the degree of inter-visibility between heiau through time. The positioning and visual impact of heiau in the southern ahupua'a of the LKFS demonstrates the construction of a complex system of management, which in its early form was operable at the level of a small community. As agricultural production intensified, chiefly interest and investment at a more intensive scale became necessary and developments in agricultural practice, social division and legitimizing structures were introduced. The formation of ahupua'a boundaries was linked through a network of inter-visible structures. The placement of these later *heiau* is such that the subsistence economy as well

as chiefly and religious authority was visually operable at an individual community level but also at a more centralized scale. Over time *heiau* decreased in number per style type, while experiencing a concomitant increase in size and total visual breadth. In this sense, dominion over the observable terrain of leeward Kohala was attained via the creation of a monumental architecture that commanded wide views over surrounding *ahupua*'a while expanding the visual network already in place. These structures legitimized production management and social inequality through demonstrating chiefly and religious control prominently on a landscape that had undergone multiple phases of agricultural reorganisation at the community level.

Acknowledgments

The Carnegie Airborne Observatory is made possible by the Gordon and Betty Moore Foundation, the John D. and Catherine T. MacArthur Foundation, Avatar Alliance Foundation, W. M. Keck Foundation, the Margaret A. Cargill Foundation, Grantham Foundation for the Protection of the Environment, Mary Anne Nyburg Baker and G. Leonard Baker Jr., and William R. Hearst III. Discussions and collaborations with Michael Graves, Patrick Kirch, Mark McCoy, Mara Mulrooney, and Julie Field contributed to this research and is much appreciated. We thank Mara Mulrooney and Mark McCoy for specific comments about the manuscript. The research was partially funded by grants to Ladefoged from the University of Auckland and the Royal Society of New Zealand Marsden Fund.

References

- Asner, G.P., Knapp, D.E., Jones, M.O., Kennedy-Bowdoin, T., Martin, R.E., Boardman, J. & Field, C.B. 2007. Carnegie Airborne Observatory: In-flight fusion of hyperspectral imaging and waveform light detection and ranging (wLiDAR) for threedimensional studies of ecosystems. *Journal of Applied Remote Sensing* doi:10.1117/1.2794018.
- Cachola-Abad, C.K. 1996. The significance of heiau diversity in site evaluations. *Cultural Resource Management* 8:11–16.
- Dye, T.S. 2014. Wealth in old Hawai'i: good-year economics and the rise of pristine states. *Archaeology in Oceania* 49(2): 59–85.
- Earle, T. 2000. Archaeology, Property and Prehistory. *Annual Review of Anthropology* 29:39–60.
- Graves, M.W. & Cachola-Abad, C.K. 1996. Seriation as a method of chronologically ordering architectural design traits: an example from Hawai'i. *Archaeology in Oceania* 31:19–32.
- Hommon, R.J. 2013. *The Ancient Hawaiian State: Origins of a Political Society*. New York: Oxford University Press.
- Kirch, P.V. 2003. Temple Sites in Kahikinui, Maui, Hawaiian Islands: their orientations decoded. *Antiquity* 78(299):102–14.
- Kirch, P.V. 2010. *How Chiefs Became Kings: Divine Kingship and the Rise of Archaic States in Ancient Hawai'i.* Berkeley: Uni-

versity of California Press.

- Kolb, M.J. 1992. Diachronic design changes in heiau temple architecture on the island of Maui, Hawai'i. *Asian Perspectives* 31(1):9–37.
- Kolb, M.J. 1994a. Monumentality and the Rise of Religious Authority in Precontact Hawai'i. *Current Anthropology* 35(5):521–547.
- Kolb, M.J. 1994b. Ritual Activity and Chiefly Economy at an Upland Religious Site on Maui, Hawai'i. *Journal of Field Archaeology* 21(4):417–436.
- Kolb, M.J. 1997. Labor, ethnohistory and the archaeology of community in Hawai'i. *Journal of Archaeological Method and Theory* 4(3):265–85.
- Kolb, M.J. 2006. The origins of monumental architecture in ancient Hawai'i. *Current Anthropology* 46:657–664.
- Ladefoged, T.N. 2014. Comment on T.S. Dye 'Wealth in old Hawai'i: good-year economics and the rise of pristine states.' *Archaeology in Oceania* 49(2):78–79.
- Ladefoged, T.N. & Graves, M.W. 2006. The Formation of Hawaiian Territories, In: I.L. Malden (ed.) *Archaeology of Oceania: Australia and the Pacific Islands*. MA: Blackwell Publishing.
- Ladefoged, T.N. & Graves, M.W. 2008. Variable Development of Dryland Agriculture in Hawai'i: A Fine-grained Chronology from the Leeward Kohala Field System, Hawai'i Island. *Current Anthropology* 49(4):771–802.
- Ladefoged, T.N., Lee, C.T. & Graves, M.W. 2008. Modeling life expectancy and surplus production of dynamic pre-contact territories in leeward Kohala, Hawai'i. *Journal of Anthropological Archaeology* 27(1): 93–110.
- Ladefoged, T.N., McCoy, M.D., Asner, G.P. & Kirch, P.V. 2011. Agricultural potential and actualized development in Hawai'i: an airborne LiDAR survey of the leeward Kohala field system (Hawai'i Island). *Journal of Archaeological Science* 38(12):3605–3619.
- Llobera, M. 2001. Building Past Landscape Perception With GIS: Understanding Topographic Prominence. *Journal of Archaeological Science* 28:1005–1014.
- Llobera, M. 2003. Extending GIS-based visual analysis: the concept of visualscapes. *International Journal of Geographic Information Science* 17(1):25–48.
- Llobera, M. 2011. Archaeological Visualization: Towards an Archaeological Information Science (AISc). *Journal of Archaeological Method and Theory* 18:193–223.
- McCoy, M.D. 2014. The Significance of Religious Ritual in Ancient Hawai'i. *Journal of Pacific Archaeology* 5(2):72–80.
- McCoy, M.D., Ladefoged, T.N., Bickler, S.H., Stephens, J. & Graves, M.W. 2012. The value of an 'eclectic and pragmatic' approach to chronology building. *Antiquity* 86:1206–1209.
- McCoy, M.D., Ladefoged, T.N., Graves, M.W. & Stephen, J.W. 2011. Strategies for constructing religious authority in ancient Hawai'i. *Antiquity* 85:927–941.
- Mulrooney, M.A. & Ladefoged, T.N. 2005. Hawaiin heiau and agricultural production in the Kohala dryland field system. *The Journal of the Polynesian Society* 114(1):45–67.
- Stokes, J.F.G. 1991. *Heiau of the island of Hawai'i*. Honolulu: Bishop Museum.

Valeri, V. 1985. *Kingship and Sacrifice: Ritual and Society in Ancient Hawaii.* Translated by P. Wissing. Chicago: The University of Chicago Press.